UN-International Strategy for Disaster Reduction

Global Platform for Disaster Risk Reduction- First Session

MOZAMBIQUE: Institutional Arrangements and Achievements

on Implementation of Hyogo Framework For Action

2001-2015

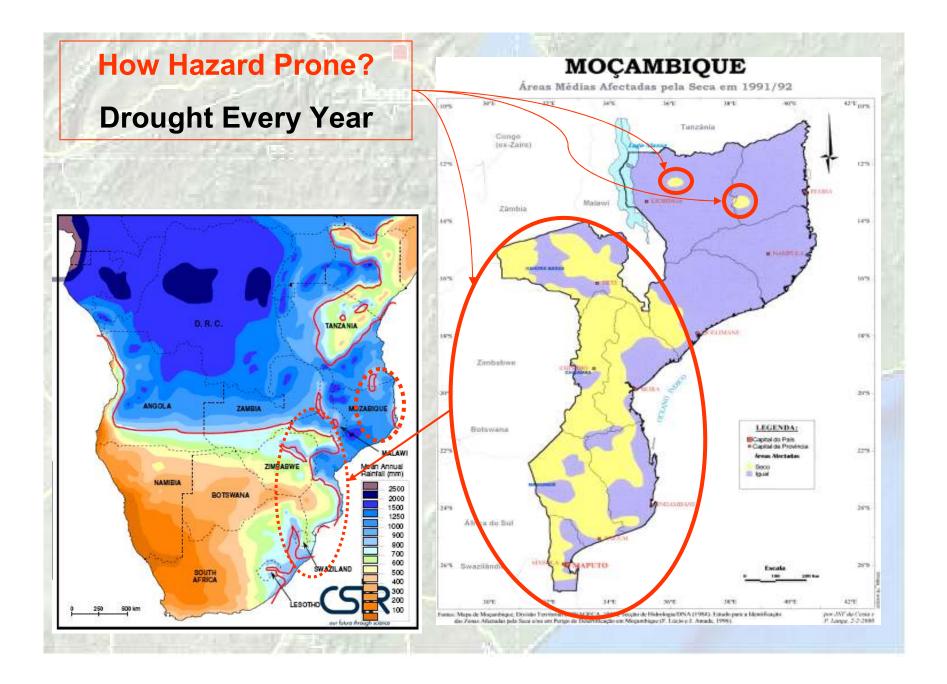
Geneva, June 2007

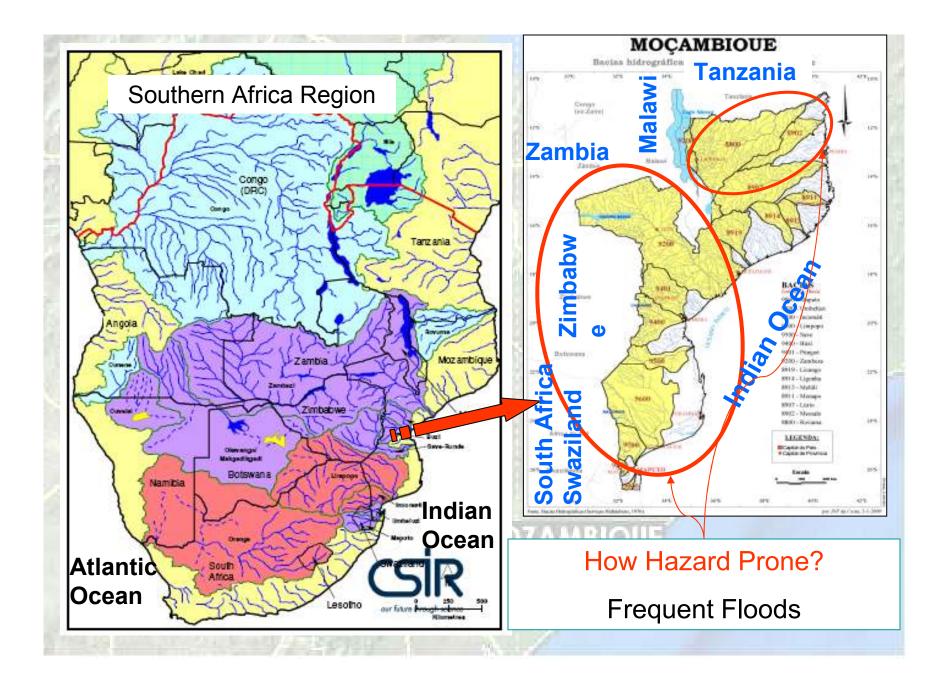
MOZAMBIQUE: Institutional Arrangements and Achievements

on Implementation of Hyogo Framework For Action 2001-2015

Why Hazard Prone?

- Inter tropical Convergence Zone
- Southern African's Thermal Depression area
- Arid and semi-arid Zone (high rainfall variability)
- Rift Valley vulnerable to earthquakes
- Exposed to Indian Ocean(2,515 km of Cost-Moz Channal)





How Hazard Prone

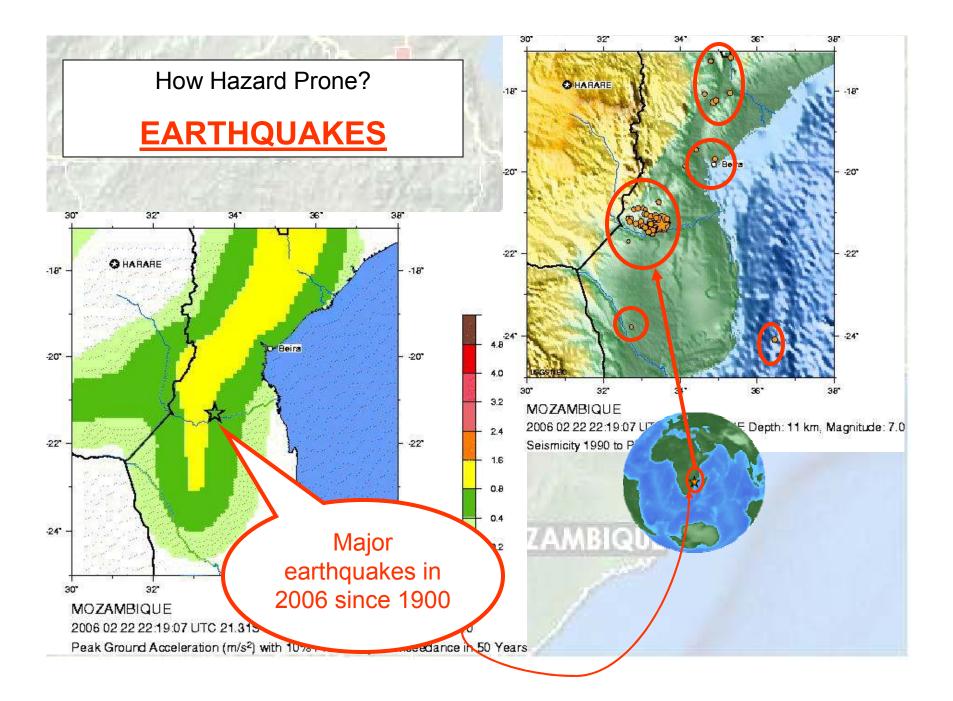
Cyclone Eline (699 death in 2000)

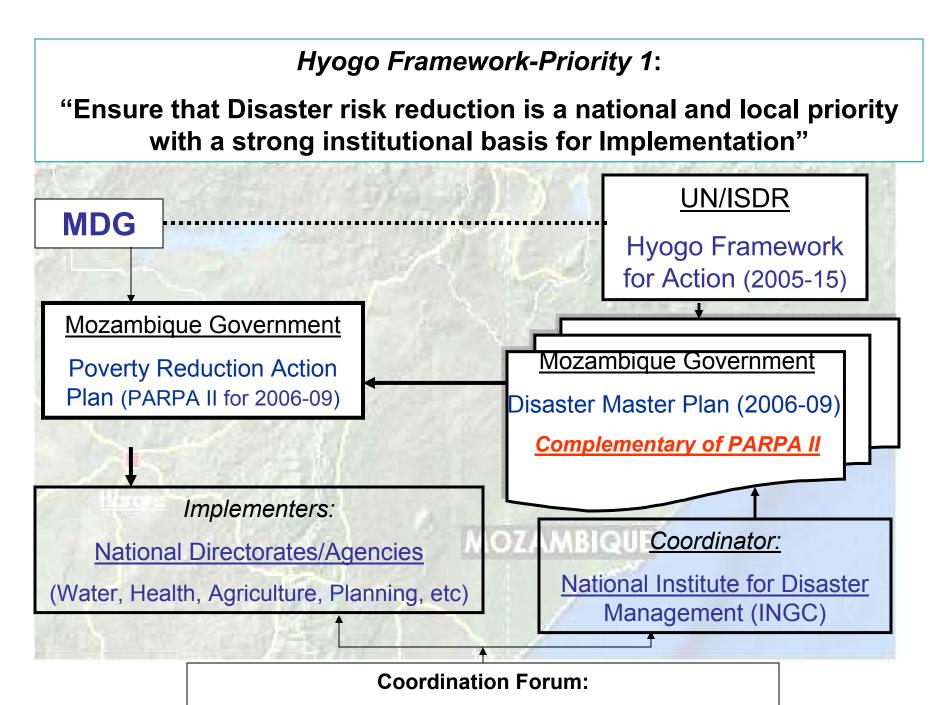


Example of Major Ciclone:

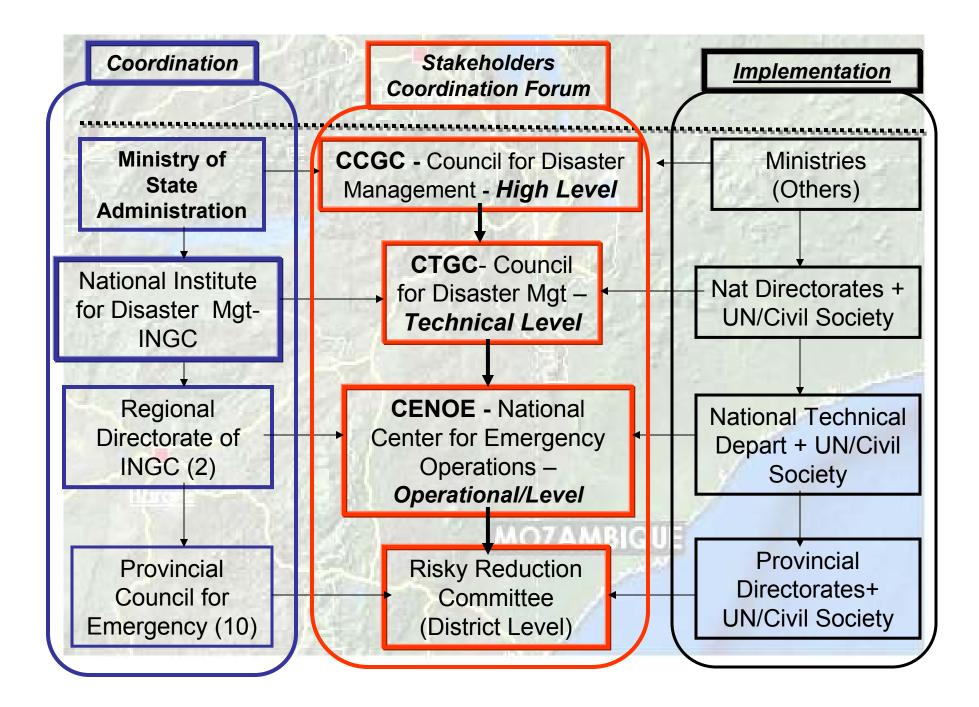
- 1. Claude 1964,
- 2. Felicia 1978,
- 3. Demoina 1984,
- 4. Nadia 1994
- 5. Hudah, Gloria and Eline in 2000,
- 6. Jafete 2003,
- 7. Boloetse 2006
- 8. Favio in 2007







Technical Committee for Disaster Management



Key Stakeholders Involved:

Government:

 Meteorological Services, Water, Agriculture, Infrastructures, Defense Force, Finance, Roads

UN Agencies:

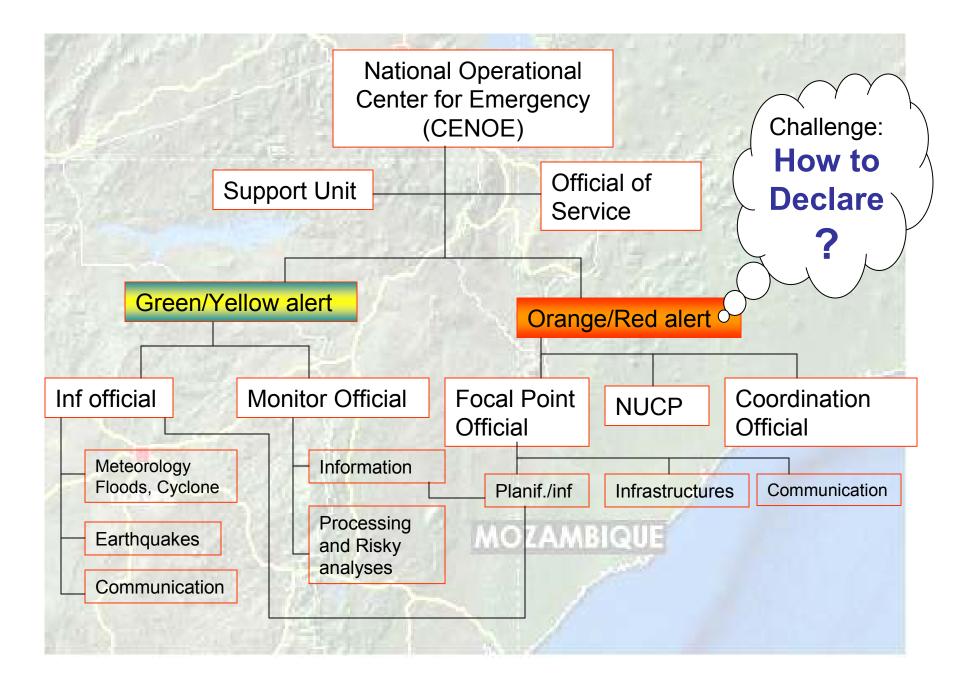
- UNDP, WFP, UNICEF, UNHCR, FAO

Cooperating/Funding Partners:

- USAID, GTZ, World Bank, others

Civil Society

NGOs, Private Companies, Research Institutions



Rainfall Season 2006/7

Three Event :

Flood in Zambeze River Basin

Tropical Cyclone Favio in South

Flash Floods in Buzi River Basin

MOZAMBIQUE

Scenarios Forecast

Rainfall above normal in Center and north

- ➢Rainfall bellow normal in south
- Cyclone uncertainty?



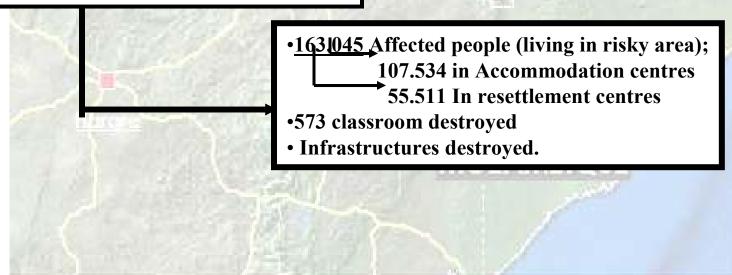
Events 2006/7: Impact on Human Beings

October - December



•<u>46.533 people affected</u> •29 death •111 Classroom destroyed •4 Clinic destroyed •Roads blocked •4.677 house full and partially destroyed

Floods in Zambeze River Basin



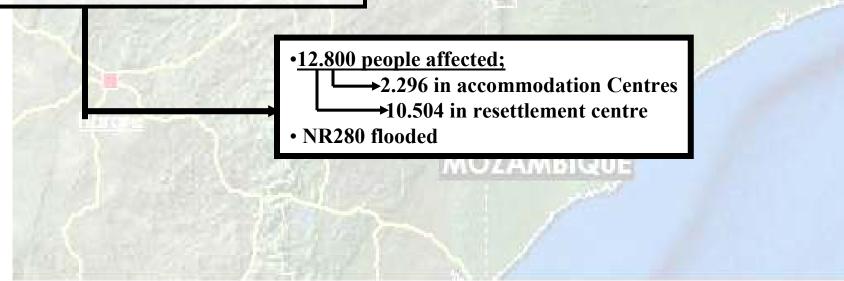
Events 2006/7: Impact on Human Beings

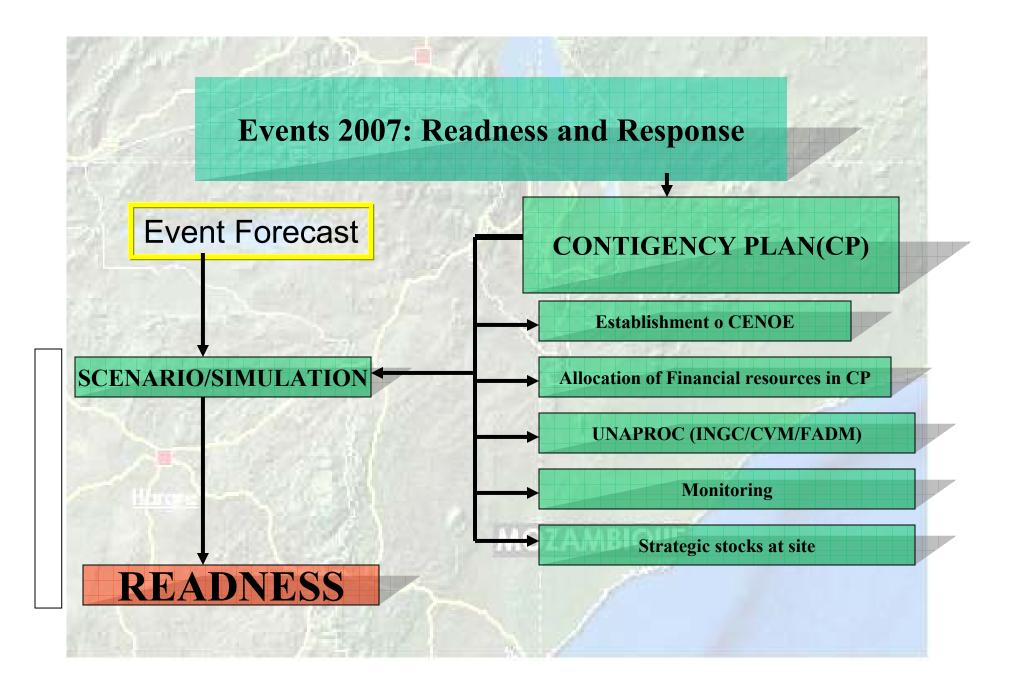
Cyclone Favio

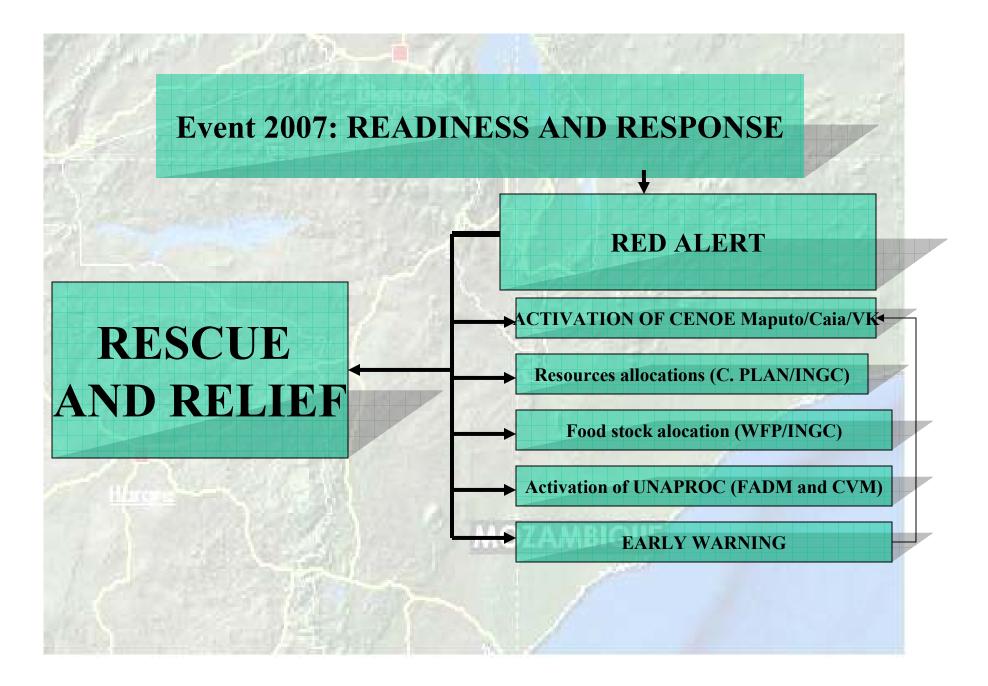


•<u>149970 People affected</u>
•9 Death
•264 Classroom destroyed
•1 Hospital
• more than 30 houses destroyed
•Fishery and tourism industry severally affected

Flash Flood in Buzi River Basin







Mozambique: Key Lessons Short Term Pillar 1: Contingency Plan **Risky and Right Decisions Decentralization, Coordination and involvement** On event training (preparedness due to vulnerability) Learning with past experiences **Government/Partners Commitment** Poverty alleviation and Development programme shall include **Disaster Issues** Medium/Long Term Pillar2: Master Plan/PARPA/MDG)

Mozambique: Weakness

- 1. 75% of population based on agriculture activity
- 2. Agricultuture economy (23% in the GDP, 2005)
- 3. Percapita income of U\$230 (UNDP, 2003)
- 4. Vulnerable infrastructures:
 - Roads, water supply system, houses, lack of
 - human resources
- 5. Law Financial Capacity and
 - High dependency on financial support
- 6. Intervention of many agencies

Recommendations

- Approval of National Disaster Act (draft available)
- Consolidation of Planning and coordination role
- Resource mobilization
- Proceeding with the Decentralization process ongoing (Strengthening government sectors)
- Continuation on establishment of early warning systems
- Rehabilitation and Construction of Infrastructures for drought and flood mitigation
- Establishment of Strategic stock for food security
- Reforestation